

PRODUCT DATASHEET

# AVEVALFM

## AVEVA's 3D Data Capture solution for registering, processing and visualising point cloud data across the asset life cycle

AVEVA LFM is an open, intelligent and collaborative solution for achieving a Trusted Living Pointcloud: a single and reliable dataset for a physical asset's captured point cloud data.


### Overview

Over the life cycle of your asset, gaps appear between what engineering plans show and the actual as-built condition. Surveying with laser scanning and other 3D data capture devices, such as handheld and UAV, closes this gap by providing an accurate picture of the as-built asset. Registering, processing and visualising that data can sometimes present you with challenges, especially when dealing with complex assets and multiple scan surveys from different moments in time.

AVEVA LFM enables surveyors, engineers and asset owners to bring point cloud data together and collaborate on a single data source. Information captured in this way can be shared and used by data stakeholders throughout the asset life cycle.

Access a reliable digital asset without having to physically visit the site with AVEVA LFM. Create pinpoint accurate deliverables by integrating as-built data into 2D drawings and 3D models. Your business can save time, cut costs and reduce risk with minimised rework, less site visits and higher accuracy.

AVEVA LFM Server enables you to register, process and visualise point cloud data across the life cycle of your asset. Data can be imported from any device and exported downstream in a variety of CAD applications.



## **Business Benefits**

#### Own your own data

- Maintain a single source of point cloud data
- Share data easily with partners and contractors

#### Reliable as-built data

- Visualise and make measurements with confidence from anywhere in the world
- Create pin-point accurate 2D and 3D CAD deliverables using as-built data
- Use your Trusted Living Pointcloud<sup>™</sup> as your
   "3D model"
- Validate as-built condition against engineering plans to ensure data integrity
- Execute flawless revamp projects with minimal rework

#### Access for data stakeholders

- Make data accessible and secure on the Cloud using AVEVA Connect<sup>™</sup>. Also available on premises and your own cloud
- Minimise risk and reduce costs associated with onsite visits
- Enable robust and collaborative enterprise planning

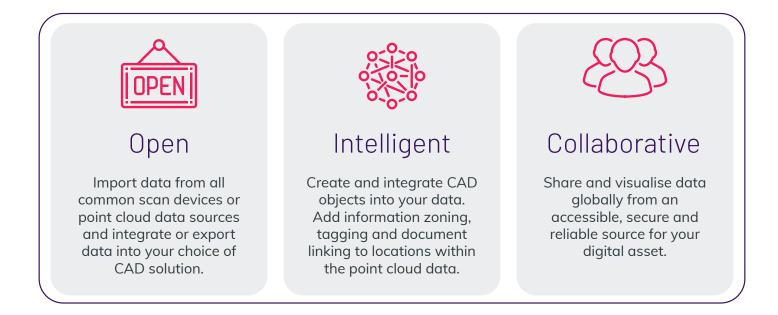
#### Handle massive datasets

- Using InfiniteCore<sup>™</sup> technology handle an unlimited number of scans
- No data is compressed or lost with uncompromised performance
- Instantly visualise and access this data using smart technology built for all levels of network access

#### Simulation and training

• Use as-built data for walk throughs of an asset for immersive and accurate experiences in simulation and training

## AVEVA LFM Key Principles



### Key Features

#### Registration

- Register scan data from a comprehensive list of compatible laser scan and 3D data capture devices<sup>\*</sup>
- Cloud-to-Cloud targetless registration option
- Register scans to a survey

#### Validation

- Smart tools validate data automatically as you add to your dataset
- Registration validation check error values and use traffic light system for customised thresholds
- Automatic Clash Detection against existing 3D models



AVEVA LFM NetView provides a window into your point cloud data. The BubbleView gives you a scanners eye view in which 3D data can be measured and intelligence added to it.



Solid Pointcloud visualisation technology gives you a clear view of massive point cloud datasets.

#### Data management

- · Identify and focus on high value areas
- Hide unwanted data
- Keep data alive by incrementally updating your dataset with new scans
- Data is never gone forever always retrievable
- Apply conversion options based on range, intensity and mask-mixed pixel

#### Visualisation

- BubbleView<sup>™</sup> access a scanner's eye view of your data. Make precise measurements, add intelligence
- HyperBubble<sup>™</sup> fly through BubbleViews meshed together into a 3D landscape
- Solid Pointcloud<sup>™</sup> a low-hardware way of rendering point cloud data into visually solid surfaces. This allows user to understand an entire site on-screen at once, then dive down deeper into an area of interest.

#### Deliverables

- Export data into CAD packages
- Use point cloud data as your 3D model when creating new designs in 2D and 3D
- Precise as-built data in deliverables that can be trusted
- Generate AVEVA LFM NetView<sup>™</sup> projects to share and collaboratively visualise globally and securely

#### Integrate CAD objects

- Bring CAD objects into your point cloud dataset from compatible packages\*
- Finding project tie-ins to help drive engineering decisions

#### Create CAD models

- Semi-automatically create as-built 3D CAD models from as-built data
- Model pipes and structural standards from the standards library

#### Add Intelligence

- Tag locations with intelligent data such as labels and links to documents within the point cloud model
- Zoning identify units and areas

#### **Cloud-enabled**

- Offload storage and computational power to cloud services
- Access via the AVEVA Connect platform for easy access and management of users in a secure data environment
- Also available on premises or your own cloud

#### **Tablet-enabled**

- Access point cloud data from mobile devices
- Take data offline when network connections are unavailable

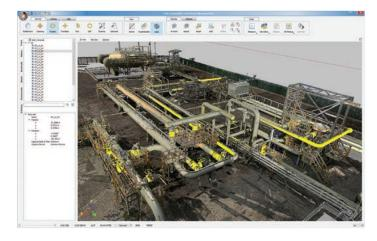
<sup>\*</sup>See table on page 5 for full compatibility details

## Open on the inputs. Open on the outputs

### AVEVA LFM Compatibility

Scan Hardware	CAD software
<ul> <li>Z+Fzfs</li> <li>FAROfls</li> <li>Leicaptz, .ptx, .zfs, .prj</li> <li>Rieglrxp, .rsp .3DD</li> <li>Trimbletzf, .ptx, .fls</li> <li>Topconcl3</li> <li>DotProduct</li> <li>Other formatspts, .las, .laz</li> </ul>	<ul> <li>AVEVA</li> <li>Hexagon PPM</li> <li>Autodesk</li> <li>Bentley</li> <li>Others</li> <li>Export industry standard file types</li> </ul>
• Other formatspts, .las, .laz	

These lists summarise AVEVA LFM's compatibility. Please get in touch to find out if your format of choice is compatible.



Achieve a Trusted Living Pointcloud of your asset and maintain it throughout the life cycle of your asset.

Contact AVEVA for an evaluation and to learn more about AVEVA LFM aveva.com/3d-data-capture



Copyright © 2019 AVEVA Group plc and its subsidiaries. All rights reserved. All product names mentioned are the trademarks of their respective holders.

aveva.com